FUSRAP MAYWOOD SUPERFUND SITE

CALL BEFORE DIGGING IN THESE AREAS

Areas on figures are approximate

(917) 275-3373

Figure Number and Name

1 - New Jersey Route 17

1 - Williams-TransCo Natural Gas Pipeline

2 - W. Hunter Avenue

3 - Interstate 80

4 – Branca Court

5 - Redstone Lane**

6 - Trudy Drive

7 - Hancock Street North

7 - Hancock Street/Brook Street

8 - Money Street

9 – Columbia Lane

10 - Garibaldi Ave

11 – U.S. Route 46

12 - Industrial Road and Pump House

Area of Concern Begins (address)

At NJ Rt 17 at Central Avenue At NJ Rt 17 at Central Avenue At 100 W. Hunter Avenue At I-80 and Long Valley Road

Remediation Complete Remediation Complete

At 58 Trudy Drive At Redstone Park

Intersection of Brook St and Garibaldi Ave

At Mitchell Street Remediation Complete

At Brook Street
All of US Route 46
Remediation Complete

Area of Concern Ends (address)

At NJ Rt 17 at 99 Essex Street At NJ Rt 17 at 99 Essex Street

At I-80 and 178 Essex Street Remediation Complete

Remediation Complete
At 70 Trudy Drive

At 70 Trudy Drive At Industrial Road

Intersection of Brook St and Garibaldi Ave

At Sidney Street
Remediation Complete
At 99 Garibaldi Ave
All of US Route 46
Remediation Complete

^{**}Remediation at the Redstone Lane RPI is complete. Remediation on the adjacent pump station utility is still necessary and is reflected on Figure 5 (Redstone Lane).

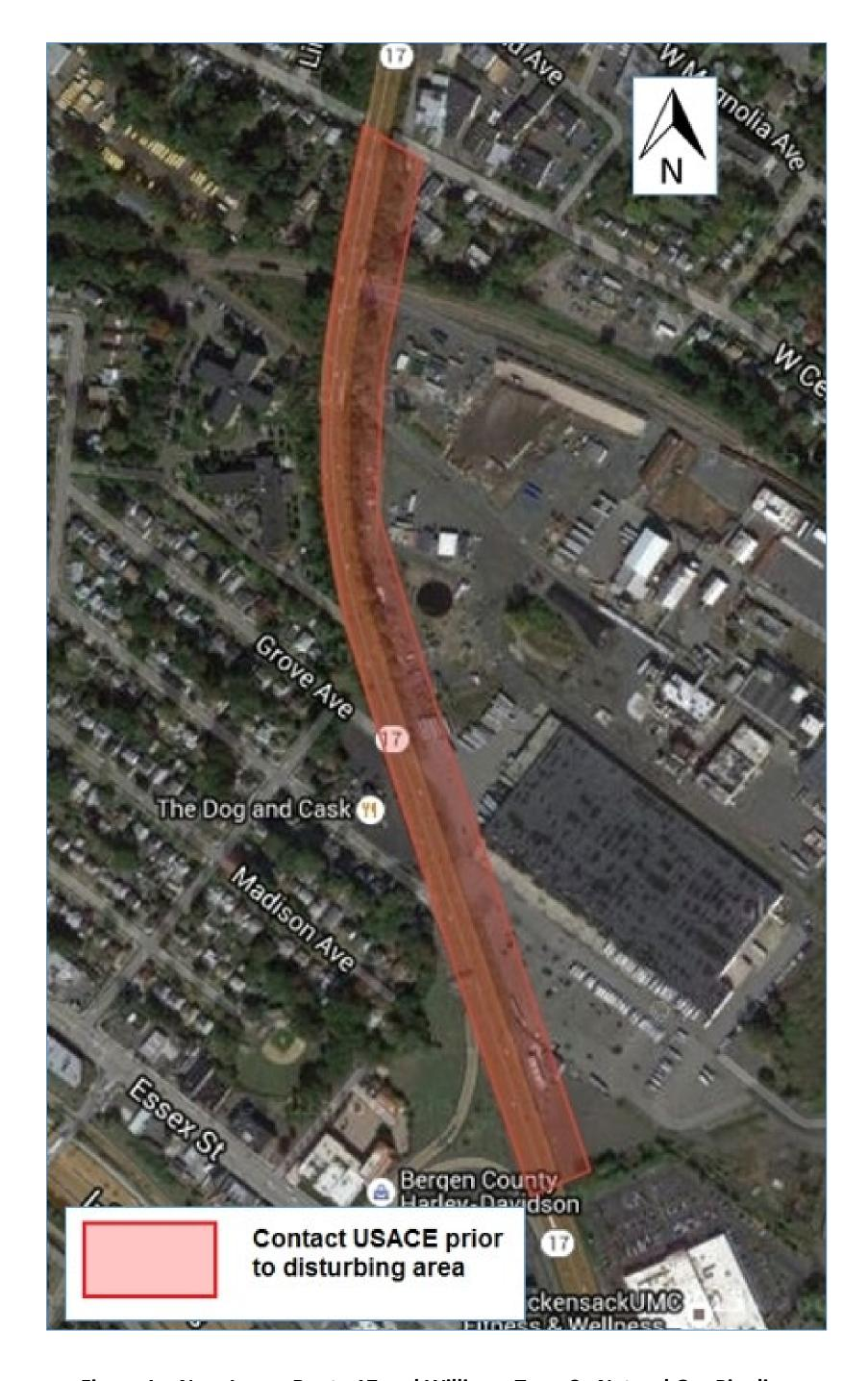


Figure 1 – New Jersey Route 17 and Williams-TransCo Natural Gas Pipeline



Figure 2 – West Hunter Avenue



Figure 3 – Interstate 80



Figure 5 – Redstone Lane




Figure 6 – Trudy Drive



Figure 7 – Hancock Street North, Hancock Street/Brook Street



Figure 8 – Money Street



Figure 10 – Garibaldi Avenue




Figure 11 – U.S. Route 46